## **Presentation Board**

Figure 1- Vicinity Map

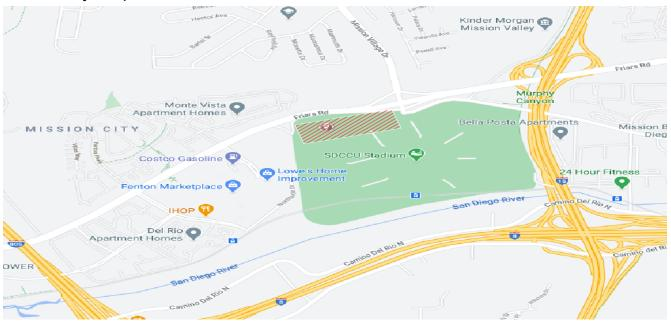


Figure 2- Site Map

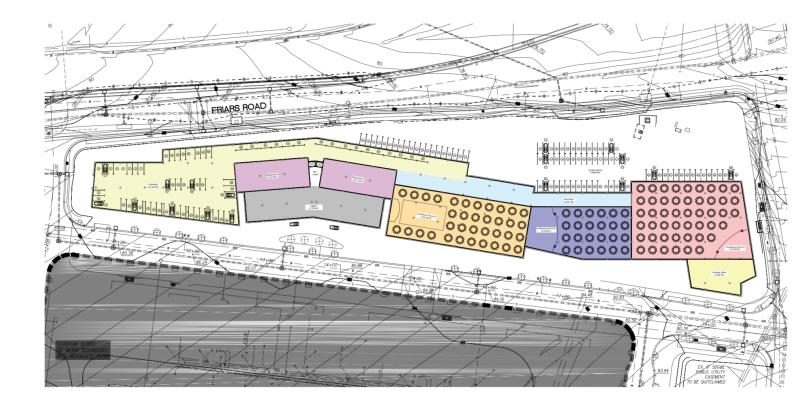


Figure 3- SWPPP and Erosion Control BMP Map

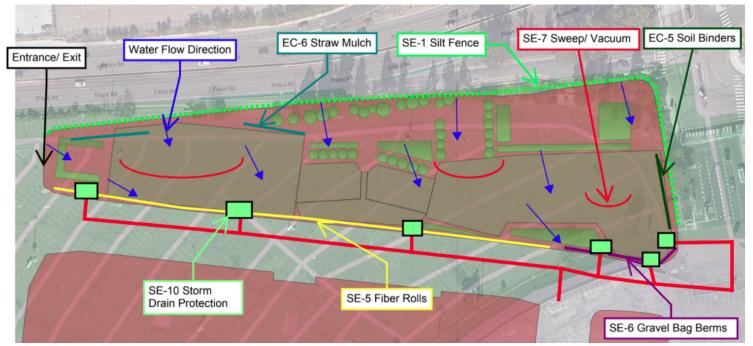


Figure 4- Live Load




Figure 5- Dead Load

